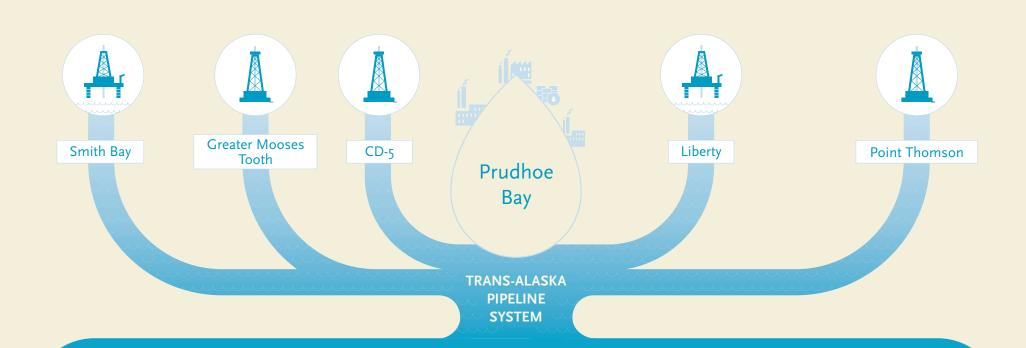
Oil and gas activity along Alaska's Beaufort Sea coast





threatens key habitat and may affect opportunities for subsistence...



Ocean Conservancy

Iñupiat hunters Pursue game in affected areas



Bowhead whales migrate along the Beaufort coast



Polar bears Use the Beaufort coast for denning and other critical activities



Caribou roam the tundra in vast herds



Pacific brant gather by the thousands around Teshekpuk Lake

and requires integrated planning & management.



Regional - scale planning



Whole - Of - Government approach



Meaningful stakeholder engagement




Identify & protect important areas



Rigorous analysis of cumulative effects

Transits of the Bering Strait



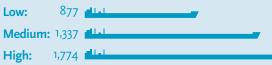
Actual

Projected for the year 2025

2008:	220	
2009:	280	dist.
2010:	430	
2011:	410	
2012:	480	<u>distant</u>
2013:	440	

Assuming container vessels do not opt to use Arctic shipping routes in place of the Suez and Panama canals.

Scenarios:



Assuming some container vessels opt to use Arctic shipping routes in place of the Suez and Panama canals.

Scenarios:

Low: 1,093

Medium: 1,876

High: 2,637

Resource: International Council on Clean Transportation's Report entitled "A 10-Year Projection of Maritime Activity in the U.S. Arctic Region" (Jan. 2015) pg. 23 Table 3.1 and pg. 57, Table 5.5

Learn more at: www.oceanconservancy.org/arctic